# **Public Hearing Districtwide Redistricting**

February 21, 2023

# THE SCHOOL BOARD OF OSCEOLA COUNTY, FLORIDA Guidelines for Establishing Redistricting Committees

### **SCHOOL COMMITTEES**

A redistricting committee representing each school involved in the redistricting process shall be established by the School Advisory Council at each affected school.

Each school committee shall be broadly representative of the school community.

Each school committee shall be composed of five members, one of which shall be an administrator at the school. No more than one of the four remaining members of the committee shall be an employee of the School District of Osceola County.

### **DISTRICTWIDE COMMITTEE**

There shall be a Districtwide Committee established. The structure of the committee shall be as follows:

- 1. Superintendent;
- 2. Deputy Superintendent of Human Services, or designee;
- 3. Assistant Superintendents for Elementary, Middle, and High School Curriculum & Instruction, or designees;
- 4. Assistant Superintendent for School Operations, or designee;
- 5. Chief Financial Officer for Business & Finance, or designee;
- 6. Chief Facilities Officer, or designee;
- 7. Director of Transportation, or designee; and
- 8. Designated Principals impacted by the redistricting process and their 5member committees.

### THE SCHOOL BOARD OF OSCEOLA COUNTY, FLORIDA

## Calendar for Establishing Attendance Zones for Harmony High, St. Cloud High, and Tohopekaliga High Schools for the 2023/2024 School Year

01/2023 - 02/2023	Staff, Principals, and School Advisory Committees meet to discuss attendance zones for Harmony High, St. Cloud High, and Tohopekaliga High schools.
01/17/2023	School Board meets to set calendar, to adopt guidelines, and to determine if any additional schools will be considered for redistricting this year.
01/23/2023 02/06/2023	Districtwide Redistricting Committee meets to review data, determine additional needs, and to prepare preliminary plans. Meetings to be held at 6:00 P.M. at the Transportation Department, International Room, 401 Simpson Road, Kissimmee, FL.
01/20/2023 01/29/2023	Public Hearing Notice to Advertise
02/21/2023	Public Hearing to adopt high school attendance zone boundaries for the 2023/2024 school year to be held at 6:00 P.M. at the Administrative Complex, 817 Bill Beck Boulevard, Kissimmee, FL.
Note:	Additional meetings may be scheduled if necessary or scheduled meetings may be cancelled if they are not required. Dates are subject to change if additional meetings are scheduled or if scheduled meetings are cancelled.
	All proposed attendance zone boundaries can be viewed at each respective school or by visiting, www.osceolaschools.net and then following the steps provided: (1) Departments, (2) Planning Services, (3) Redistricting & School Zoning Information, (4) Redistricting, (5) Harmony High, St. Cloud High, and Tohopekaliga High School Redistricting

## THE SCHOOL BOARD OF OSCEOLA COUNTY, FLORIDA

# Calendar for Establishing Attendance Zones for Celebration High and Osceola High Schools for the 2023/2024 School Year

01/2023 - 02/2023	Staff, Principals, and School Advisory Committees meet to discuss attendance zones for Celebration High and Osceola High schools.
01/17/2023	School Board meets to set calendar, to adopt guidelines, and to determine if any additional schools will be considered for redistricting this year.
01/30/2023 02/13/2023	Districtwide Redistricting Committee meets to review data, determine additional needs, and to prepare preliminary plans. Meetings to be held at 6:00 P.M. at the Transportation Department, International Room, 401 Simpson Road, Kissimmee, FL.
01/20/2023 01/29/2023	Public Hearing Notice to Advertise
02/21/2023	Public Hearing to adopt high school attendance zone boundaries for the 2023/2024 school year to be held at 6:00 P.M. at the Administrative Complex, 817 Bill Beck Boulevard, Kissimmee, FL.
Note:	Additional meetings may be scheduled if necessary or scheduled meetings may be cancelled if they are not required. Dates are subject to change if additional meetings are scheduled or if scheduled meetings are cancelled.
	All proposed attendance zone boundaries can be viewed at each respective school or by visiting, www.osceolaschools.net and then following the steps provided: (1) Departments, (2) Planning Services, (3) Redistricting & School Zoning Information, (4) Redistricting, (5) Celebration High and Osceola High School Redistricting

### THE SCHOOL BOARD OF OSCEOLA COUNTY, FLORIDA

## Calendar for Establishing Attendance Zones for Hickory Tree Elementary and Narcoossee Elementary Schools for the 2023/2024 School Year

01/2023 - 02/2023	Staff, Principals, and School Advisory Committees meet to discuss attendance zones for Hickory Tree Elementary and Narcoossee Elementary schools.
01/17/2023	School Board meets to set calendar, to adopt guidelines, and to determine if any additional schools will be considered for redistricting this year.
01/25/2023 02/08/2023	Districtwide Redistricting Committee meets to review data, determine additional needs, and to prepare preliminary plans. Meetings to be held at 6:00 P.M. at the Transportation Department, International Room, 401 Simpson Road, Kissimmee, FL.
01/20/2023 01/29/2023	Public Hearing Notice to Advertise
02/21/2023	Public Hearing to adopt elementary school attendance zone boundaries for the 2023/2024 school year to be held at 6:00 P.M. at the Administrative Complex, 817 Bill Beck Boulevard, Kissimmee, FL.
Note:	Additional meetings may be scheduled if necessary or scheduled meetings may be cancelled if they are not required. Dates are subject to change if additional meetings are scheduled or if scheduled meetings are cancelled.
	All proposed attendance zone boundaries can be viewed at each respective school or by visiting, www.osceolaschools.net and then following the steps provided: (1) Departments, (2) Planning Services, (3) Redistricting & School Zoning Information, (4) Redistricting, (5) Hickory Tree Elementary and Narcoossee Elementary School Redistricting

#### Proposals for Attendance Zones for Elementary and High Schools for the 2023/2024 School Year Osceola District Schools

In an attempt to balance school populations, seven existing schools serving the Kissimmee, and St. Cloud areas could be affected by redistricting changes.

Representatives (parents and staff) of the existing seven schools, along with district staff were involved in the preparation of the accompanying information.

The School Board of Osceola County will hold a Public Hearing and adopt a plan for attendance zones for the 2023/2024 School Year for the following schools:

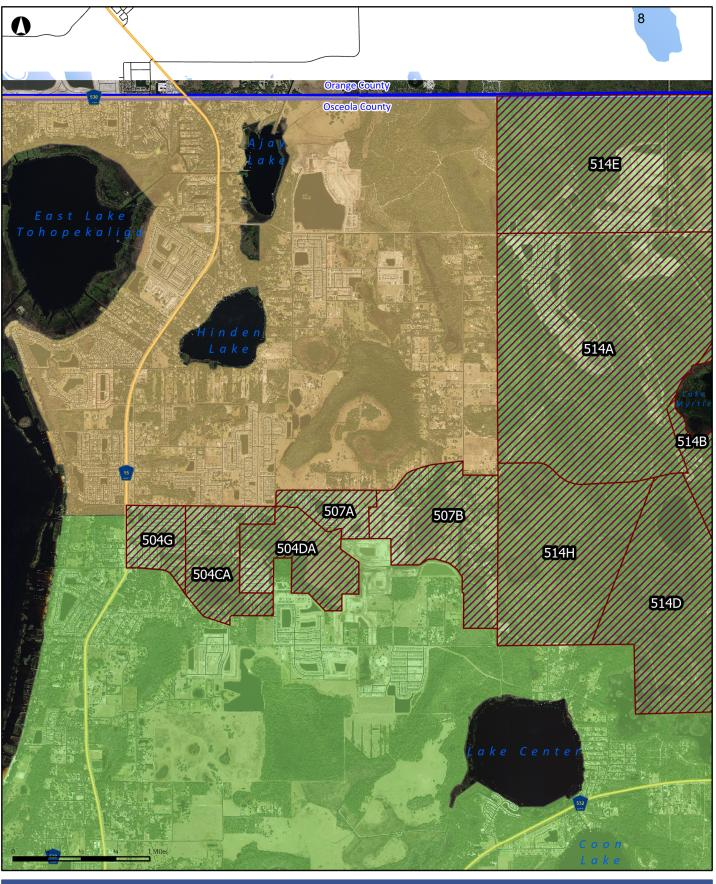
Grades K-5:	Hickory Tree Elementary and Narcoossee Elementary
Grades 9-12:	Celebration High, Harmony High, Osceola High,
	St. Cloud High, and Tohopekaliga High

The Public Hearing is as follows:

Public Hearing 6:00 P.M. February 21, 2023 Central Administrative Center Board Room 817 Bill Beck Boulevard Kissimmee, Florida 34741

All proposed attendance zone boundaries can be viewed at each respective school or by visiting, <u>www.osceolaschools.net</u> and then following the steps provided: (1) Departments, (2) Planning Services, (3) Redistricting & School Zoning Information, (4) Redistricting, and (5) Hickory Tree Elementary, Narcoossee Elementary, Celebration High, Harmony High, Osceola High, St. Cloud High School, and Tohopekaliga High Redistricting.

Osceola Star: 01/20/2023 Orlando Sentinel: 01/29/2023 2023/2024 and 2024/2025 Proposed Changes to Harmony High, St. Cloud High, and Tohopekaliga High Schools' Attendance Zone Boundaries



Proposed Plan 2 Redistricting Area HRHS to TKHS area 200m

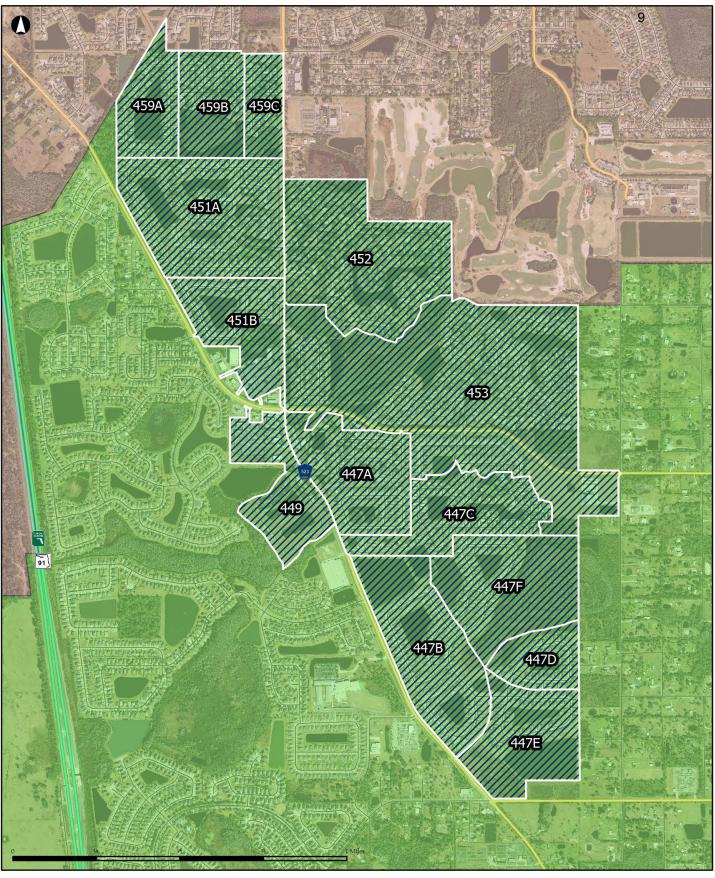
Draft redistricting proposed for SY2425

Planning Services Department The School District of Osceola County, FL



Harmony High
 Tohopekaliga High
 Draft\_HRHStoTKHS

Disclaimset All data, information, and maps are provided "as is" without any warranty or representation of accuracy, timeliness, or completeness. The School District of Oscola County, Horida (the "School District") cannot accept any responsibility for errors, omissions, or positional accuracy. The School District specifically disclaims any warranty, either sepress or implicit, including: without limitation, the implied warranties of mechantability and fitness for a particular purpose. The burden of determining accuracy, timeliness, merchantability, and fitness for a particular use rests solely on the requestor, and the requestor assumes all tisk as to quality and performance. In no event will the School District or its off be liable for any direct, indicental, pescil, consequential, or other damages, including, without limitation, loss of profit, artising out of the use of the data, information, and maps even the limitations of the data, information, and maps, including, without limitation, the fact that the data, information, and maps are dynamic and are in a constant state of maintenance, correction, and update.



Proposed Redistricting Area HRHS to SCHS area zoom

Draft redistricting proposed for SY2425

Planning Services Department The School District of Osceola County, FL

Harmony High

St Cloud High

/// Draft\_HRHStoSCHS

Disclaimsert All data, information, and maps are provided "as is" without any warranty or representation of accuracy, timeliness, or completeness. The School District of Oseola County, Horida (the "School District") cannot accept any responsibility for errors, omissions, or positional accuracy. The School District specifically disclaims any warranty, either express or implicit, including, without limitation, the implied warranties of mechanizability and fitness for a particular purpose. The burden of determining accuracy, timeliness, merchanizability, and fitness for a particular use rests solely on the requestor, and the requestor assumes all tisk ato quality and performance. In no event will the School District or its affe be lable for any direct, indicental, guescil, consequential, or other damages, including, without limitation, loss of profit, atting out of the use of the data, information, and maps even if the School District to a ben advised of the possibility of such damages. The requestor asknowledges and accepts the limitations of the datas, information, and maps, including, without limitation, the fact that the data, information, and maps are dynamic and are in a constant state of maintenance, correction, and update.

Alternate Plan											
HRHS to TKHS and SCHS SY2324	School	Plan Area	Year	Grades 9-12	CHOICE Sending	CHOICE Receiving	NET TOTAL 9-12	Functional Capacity	Utilization	Functional Capacity W/ Relocatable	Functional Utilization W/ Relocatable
SB Member: 5	HRHS	10	2023/2024	3,530	629	148	3,049	2,781	110%	2,894	105%
	HRHS	10	2023/2024	3,180	567	148	2,761	2,781	99%	2,894	95%
	HRHS	10	2024/2025	3,085	580	148	2,653	2,781	95%	2,894	92%
	HRHS	10	2025/2026	3,364	594	148	2,918	2,781	105%	2,894	101%
Nova HS to open (students moved TBD)	HRHS	10	2026/2027	3,789	594	148	3,343	2,781	120%	2,894	115%
HRHS to TKHS SY2324	School	Plan Area	Year	Grades 9-12	CHOICE Sending	CHOICE Receiving	NET TOTAL 9-12	Functional Capacity	Utilization	Functional Capacity W/ Relocatable	Functional Utilization W/ Relocatable
SB Member: 5	TKHS	4	2023/2024	2,990	504	276	2,762	2,916	95%	2,916	95%
	TKHS	4	2023/2024	3,233	524	244	2,953	2,916	101%	2,916	101%
	TKHS	4	2024/2025	3,235	486	244	2,993	2,916	103%	2,916	103%
	TKHS	4	2025/2026	3,233	472	244	3,005	2,916	103%	2,916	103%
Nova HS to open (students moved TBD)	ткнз	4	2026/2027	3,267	472	244	3,039	2,916	104%	2,916	104%
HRHS to SCHS SY2425	School	Plan Area	Year	Grades 9-12	CHOICE Sending	CHOICE Receiving	NET TOTAL 9-12	Functional Capacity	Functional Utilization	Functional Capacity W/ Relocatable	Functional Utilization W/ Relocatable
SB Member: 5	SCHS	9	2023/2024	2,075	234	489	2,330	2,086	112%	2,229	105%
Wing Addition +525 StuSta	SCHS	9	2024/2025	2,037	215	489	2,311	2,585	89%	2,728	85%
	SCHS	9	2024/2025	2,512	257	442	2,697	2,585	104%	2,728	99%
	SCHS	9	2025/2026	2,445	230	442	2,657	2,585	103%	2,728	97%
Nova HS to open (students moved TBD)	SCHS	9	2026/2027	2,518	230	442	2,730	2,585	106%	2,728	100%

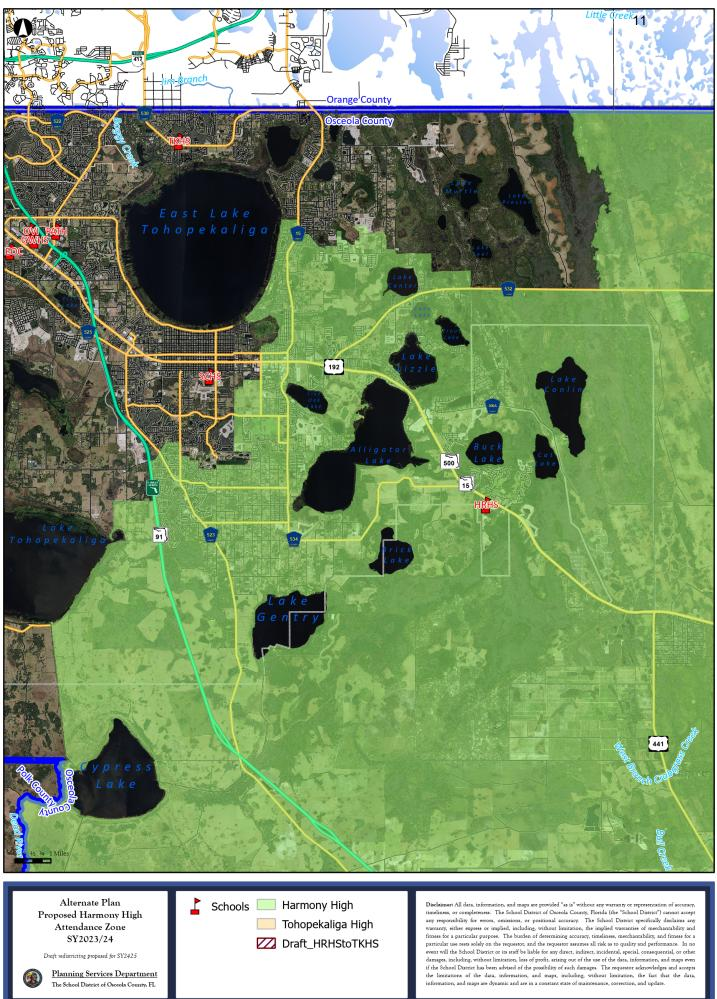
#### Notes:

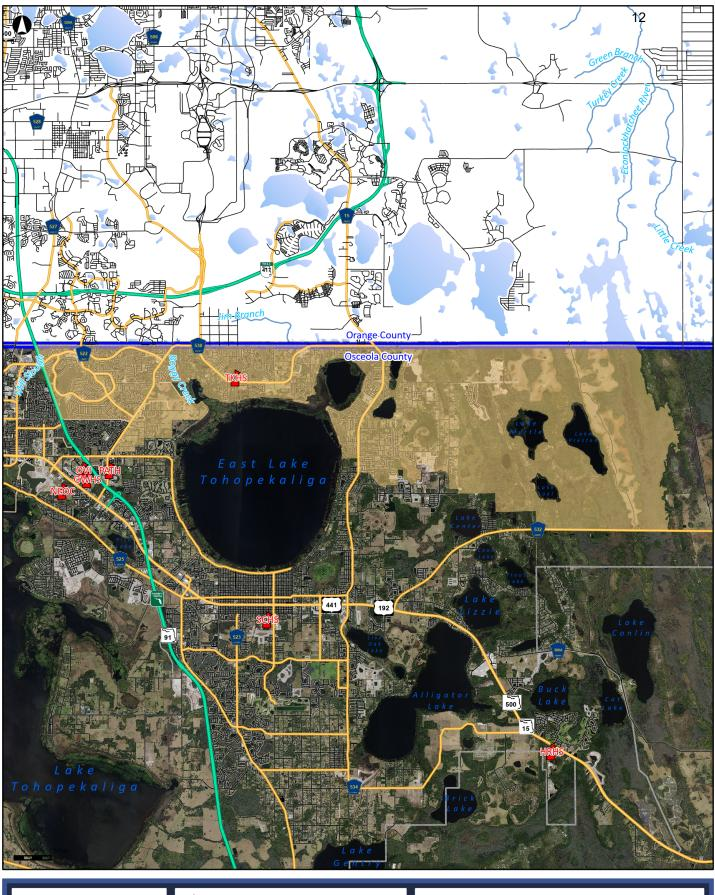
Choice in and out based on current calculations

Assumes all Choice students in redistricting area continue to attend Choice school

Does not account for future redistricting which may occur for the 2024/25 or 2025/26 school years

There is the potential of a new Charter school to open for the 2024/25 school year within the NCES, NCMS, and HRHS attendance zones, this has the potential to change projections students in the Narcoossee Rd, Harmony Community, and Hickory Rd areas High School "AAA" Nova Rd planned to open for SY2026/27 total boundary to be determined

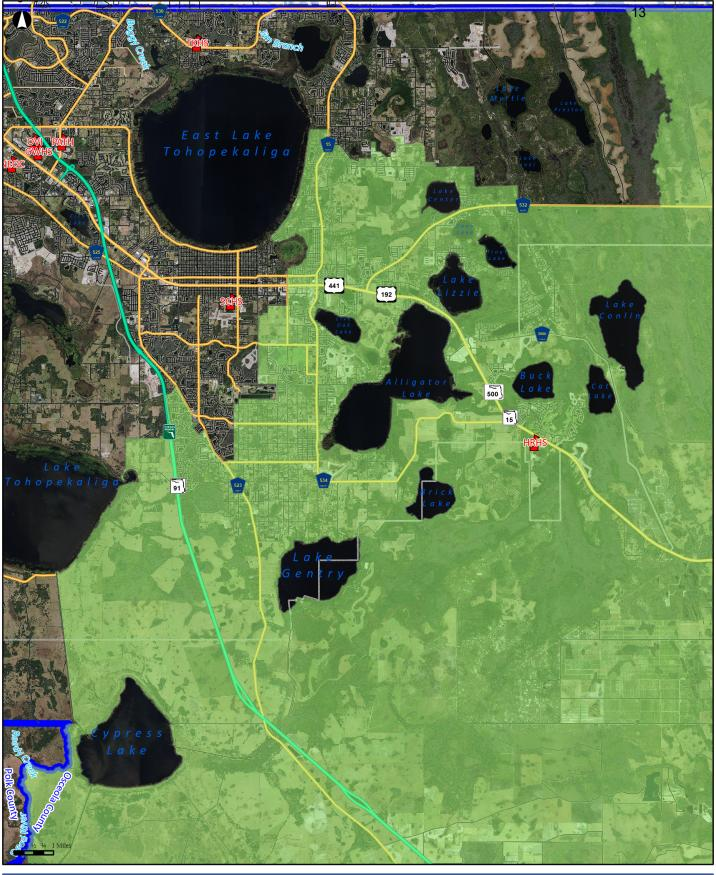




Alternate Plan Proposed Tohopekaliga High Attendance Zone SY2023/24 Draft redistricting proposed for SY2425

Planning Services Department The School District of Osceola County, FL

上 Schools 🥅 Harmony High Tohopekaliga High Z Draft\_HRHStoTKHS Disclaimset All data, information, and maps are provided "as is" without any warranty or representation of accuracy, timeliness, or completeness. The School District of Oscola County, Horida (the "School District") cannot accept any responsibility for errors, omissions, or positional accuracy. The School District specifically disclaims any warranty, richter sepress or implicit, including, without limitation, the implied warranties of merchantability and fitness for a particular purpose. The burden of determining accuracy, timeliness, merchantability and fitness for a particular use rests solely on the requestor, and the requestor assumes all tisk at to quality and performance. In no event will the School District or its solf be liable for any direct, indicatal, guescil, consequential, or other damages, including, without limitation, loss of profit, atting out of the use of the data, information, and maps even if the School District is a been advised of the possibility of such damages. The requestor acknowledges and accepts the limitations of the datas, information, and maps, including, without limitation, the fact that the data, information, and maps are dynamic and are in a constant state of maintenance, correction, and update.

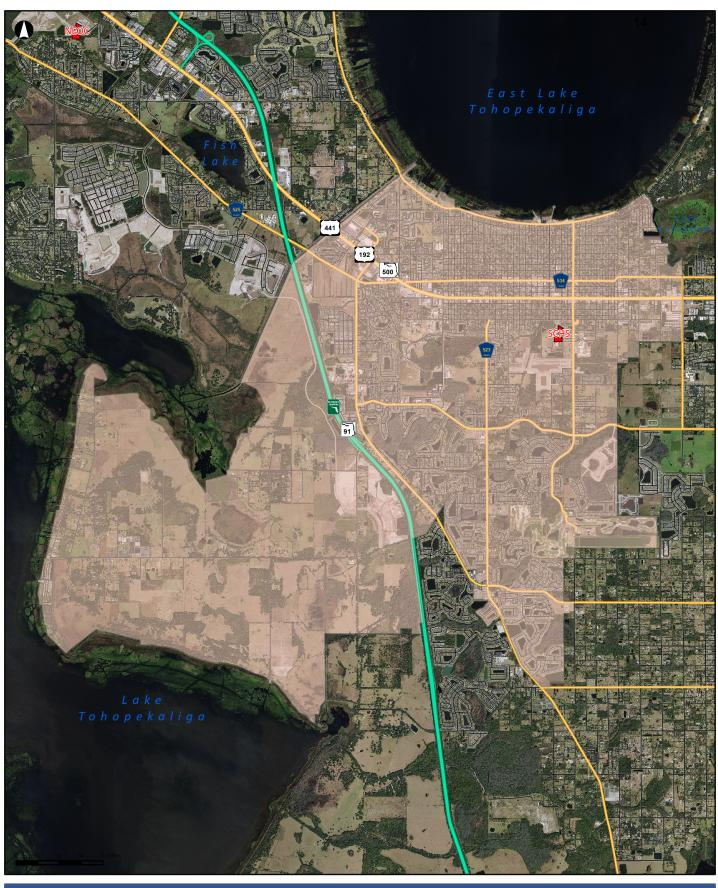


Proposed Harmony High Attendance Zone <u>SY2024/25</u> Draft redistricting proposed for SY2425

> Planning Services Department The School District of Osceola County, FL



Schools Harmony High St Cloud High Disclaimset All data, information, and maps are provided "as is" without any warranty or representation of accuracy, timeliness, or completeness. The School District of Oscola County, Horida (the "School District") cannot accept any responsibility for errors, omissions, or positional accuracy. The School District specifically disclaims any warranty, either sepress or implicit, including: without limitation, the implied warranties of mechantability and fitness for a particular purpose. The burden of determining accuracy, timeliness, merchantability, and fitness for a particular use rests solely on the requestor, and the requestor assumes all tisk as to quality and performance. In no event will the School District or its off be liable for any direct, indicental, pescil, consequential, or other damages, including, without limitation, loss of profit, artising out of the use of the data, information, and maps even the limitations of the data, information, and maps, including, without limitation, the fact that the data, information, and maps are dynamic and are in a constant state of maintenance, correction, and update.



Proposed St. Cloud High Attendance Zone SY2024/25

Draft redistricting proposed for SY2425
Planning Services Department
The School District of Osceola County, FL



Disclaimset All data, information, and maps are provided "as is" without any warranty or representation of accuracy, timeliness, or completeness. The School District of Oscola County, Horida (the "School District") cannot accept any responsibility for errors, omissions, or positional accuracy. The School District specifically disclaims any warranty, richter sepress or implicit, including, without limitation, the implied warranties of merchantability and fitness for a particular purpose. The burden of determining accuracy, timeliness, merchantability and fitness for a particular use rests solely on the requestor, and the requestor assumes all tisk at to quality and performance. In no event will the School District or its solf be liable for any direct, indicatal, guescil, consequential, or other damages, including, without limitation, loss of profit, atting out of the use of the data, information, and maps even if the School District is a been advised of the possibility of such damages. The requestor acknowledges and accepts the limitations of the datas, information, and maps, including, without limitation, the fact that the data, information, and maps are dynamic and are in a constant state of maintenance, correction, and update.

reated By: E. Kozielski

Proposed Streets to Transfer from Harmony High School to Tohopekalia High School 2023/2024

Alternate Plan Streets to Transfer from Harmony High to Tohopekaliga High								
ABSHER LN	FOX HEDGE LN	PADDLE RD						
ABSHER RD	GRASSLAND AVE	PERUGIA LN						
APPENINE LOOP EAST	GREENERY LN	PIADA LN						
APPENINE LOOP WEST	HICKORY DOWNS WAY	PINE PRESERVE CT						
ARBORETUM ST	HONEYBELL WAY	PINES END PL						
BARNSTORM WAY	JACK BRACK RD	PLAYA DEL SOL LN						
BEGGS RD	JONES RD	POLARIS DR						
BLUE POND WAY	JOURNEY PL	PROSPECT TRL						
BOOTLACE WAY	LAZIO ST	QUEST ST						
CAMILLA ST	LITTLE LN	RAMBLING RD						
CANTANIA CT	LONE PALM WAY	RANGER DR						
CEDAR POINT WAY	LUISA CT	RAVENA AVE WEST						
CHASETREE LN	MARSH VIEW ST	RAVENA AVE EAST						
CHERRY BLOSSOM LOOP	MCMICHAEL RD	RIMINI DR						
CIRCLE ROCK WAY	MIRAGE PL	RIVER CREEK LN						
CITRUS GROVE CT	MOSSY OAK RD	ROVER WAY						
CLIFF WAY	N NARCOOSSEE RD	RUBY ROSE LN						
COSTA DEL SOL DR	NARCOOSSEE DEL SOL BLVD	SABAL DR						
CUTKE RD	NATURE VIEW RD	SABLE GLEN DR						
CYRILS DR	ODYSSEY TRCE	SANDY SPRINGS CT						
DAYPACK LN	ORANGE HILL ST	SASSARI AVE						
DEL WEBB BLVD	ORCHARD VIEW ST	SCOUT ST						
DOUGLAS FIR DR	OUTBACK RD	SHIMMERING SHORES LN						
FLATWOOD ST	OUTBACK RD WEST	SIBONEY ST						

Alternate Plan Streets to Transfer from Harmony High to Tohopekaliga High cont.								
SICILY DR	TRACIE WAY	WALLIS LN						
SILO DR	TRAILBLAZE BND	WAYFARER CT						
SILVERBELL TRL	TRAILS END CT	WHITE BLOSSOM CIR						
SORRENTO BLVD EAST	UMBRIA LN	WIGGINS RD						
SORRENTO BLVD WEST	UNDERWOOD AVE	WINDING PATH WAY						
SPRINGER ST	VANGUARD CT	WYCLIFFE WAY						
SUGARBUSH ST	VENTURE WAY	WYNELL ST						
TIBER WAY	VICENZA ST	ZUNI RD						
TIMBER MEADOW WAY	VILLA ROSA AVE							
TIMBERLAND AVE	VOYAGER AVE							

Proposed Streets to Transfer from Harmony High School to St. Cloud High School 2024/2025

Streets to Transfer from Harmony High to St. Cloud High									
ALLEGRA CIR	EDGEHILL CT	OPAL CIR							
ANN ARBOR CT	ELBIB DR	PINE TREE DR							
ARROYO CIR	EXCALIBUR CT	PORTOFINO VISTA BLVD							
BAJA DR	GATOR BAY LN	RENAISSANCE CT							
BAY VIEW CT	GATOR BAY CREEK BLVD	RICHMONT LOOP							
BAYVIEW LN	GEORGETOWN CT	SAN ISIDRO CIR							
BELLWOOD WAY	GINA ANNE CT	SAWGRASS CREEK CIR							
BELLWOOD CT	GISELLE CT	SEDGEFIELD CT							
BLUE JAY CT	GLENWICK CT	SEDGEFIELD DR							
CABO ROJO DR	GLENWICK DR	SEVEN OAKS DR							
CAMELOT BLVD	GUENEVERE CT	SIR LANCELOT CIR							
CANOE CIR	HEATHGATE DR	SOARING DR							
CANOE CREEK RD	HEATHGATE CT	SUMMER RAYE CT							
CAYMAN COVE CIR	HILLTOP PL	SWEETGUM ST							
CHANNING DR	INTERIOR ST	SWEETHEART CT							
CIALELLA PASS	KALEIGH CT	SWEETWATER BLVD							
CLEAR BROOK PL	KELSEY LN	TALEGA DR							
COUNTRYSIDE VIEW DR	KYLE DR	TIKIMBER WAY							
COUNTRYSIDE VIEW CT	LEBA LN	TIMBER CREST DR							
COVINGTON DR	MERLIN WAY	TRUJILO LN							
CREEKWAY ST	MICAH CT	VEGA CREEK DR							
CROSSING CREEK BLVD	MOCA DR	WHALEYS CANOE DR							
DEATA CT	NEWBERRY WAY	WOOD WIND PL							
DOVERSHIRE CT	NOAH CIR	WOODBINE DR							
EAGLE LANDING DR	OLDE KINGS CT								
ALLEGRA CIR	OLDE QUEENS CT								

# 2023/2024 Proposed Changes to Celebration High and Osceola High Schools' Attendance Zone Boundaries



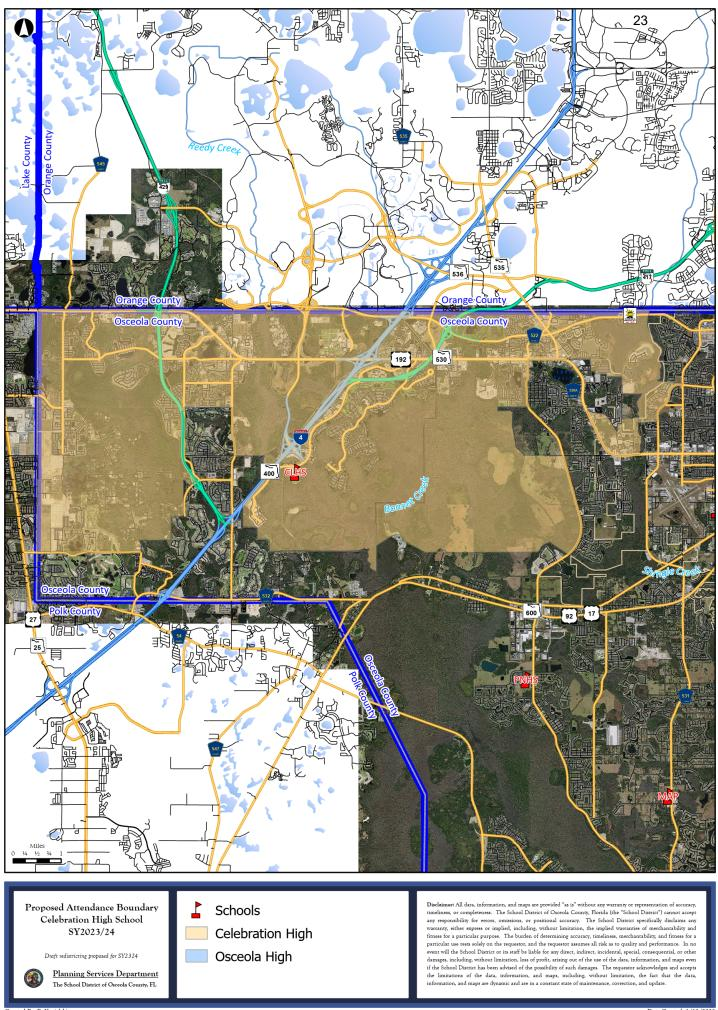
CLHS to OCHS	School	Plan Area	Year	Grades 9-12	CHOICE Sending	CHOICE Receiving	NET TOTAL 9-12	Functional Capacity	Functional Utilization	Functional Capacity W/ Relocatable	Functional Utilization W/ Relocatable
	CLHS	1a	2023/2024	2,803	280	290	2,813	2,677	105%	2,772	101%
265 Students Projected to move in Study Areas	CLHS	1a	2023/2024	2,537	280	290	2,547	2,677	95%	2,772	92%
	CLHS	1a	2024/2025	2,724	296	290	2,718	2,677	<b>102%</b>	2,772	98%
	CLHS	1a	2025/2026	2,884	312	290	2,862	2,677	107%	2,772	103%
	CLHS	1a	2026/2027	2,859	312	290	2,837	2,677	106%	2,772	102%
CLHS to OCHS	School	Plan Area	Year	Grades 9-12	CHOICE Sending	CHOICE Receiving	NET TOTAL 9-12	Functional Capacity	Functional Utilization	Functional Capacity W/ Relocatable	Functional Utilization W/ Relocatable
SB Member: 1	OCHS	3	2023/2024	3,034	934	344	2,444	2,478	99%	2,811	87%
	OCHS	3	2023/2024	3,298	934	344	2,708	2,478	109%	2,811	96%
	OCHS	3	2024/2025	3,329	981	344	2,692	2,478	109%	2,811	96%
	OCHS	3	2025/2026	3,342	1,068	344	2,618	2,478	106%	2,811	93%
	OCHS	3	2026/2027	3,298	1,068	344	2,574	2,478	104%	2,811	92%

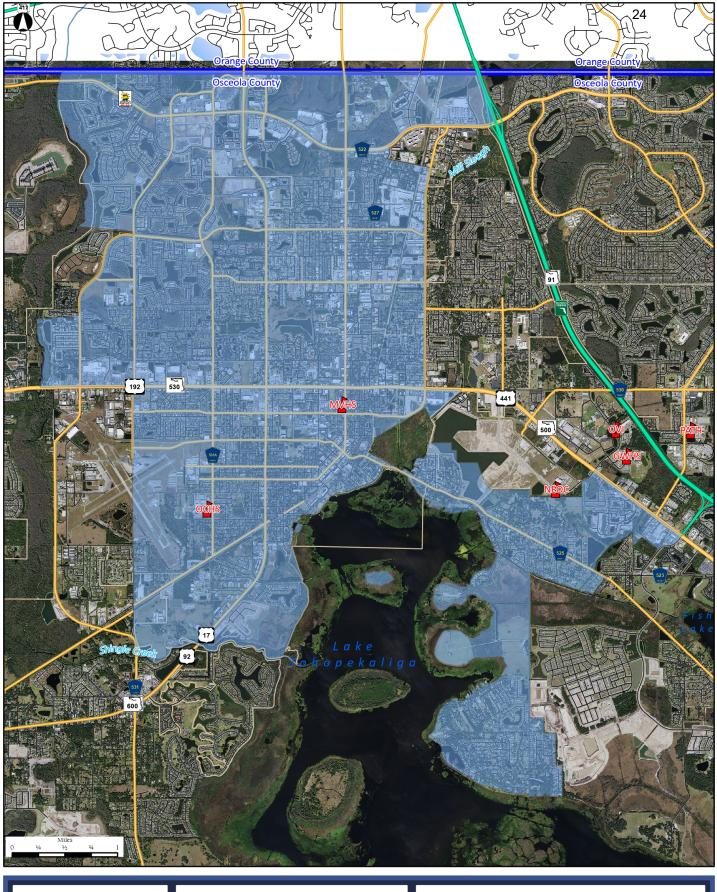
#### Notes:

Choice in and out based on current calculations

Assumes all students in redistricting area go to the new school

Does not account for future redistricting





Proposed Attendance Boundary Osceola High School SY2023/24

Draft redistricting proposed for SY2324

<u>Planning Services Department</u> The School District of Osceola County, FL

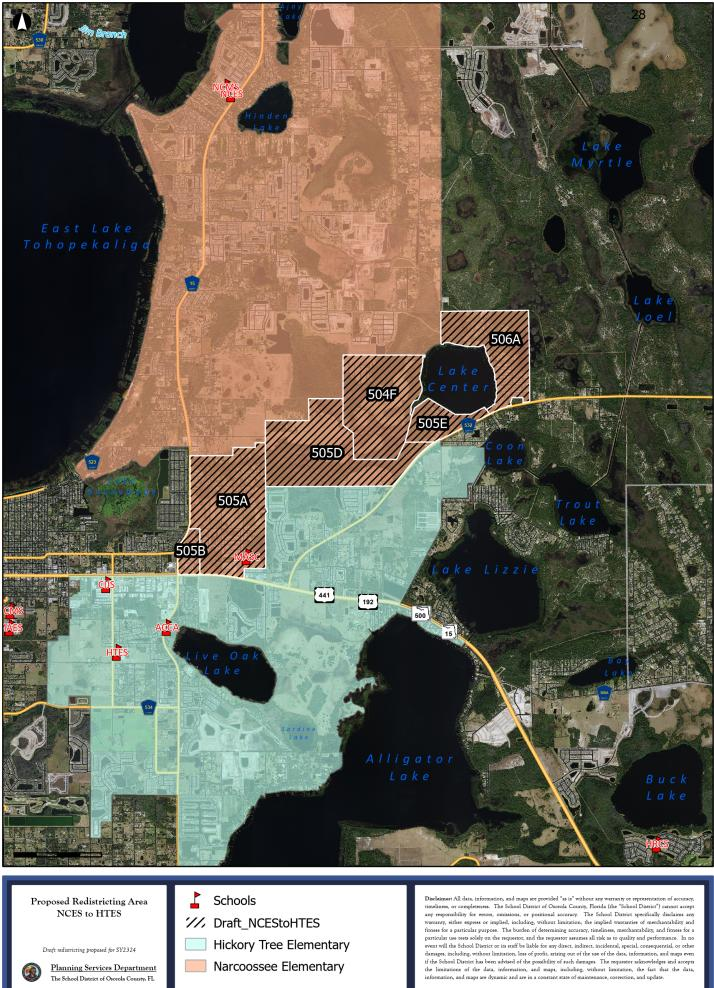


┢

Schools Celebration High Osceola High Disclaimser All data, information, and maps are provided "as is" without any warranty or representation of accuracy, timeliness, or completeness. The School District of Oscoola County, Horida (the "School District") cannot accept any responsibility for errors, omissions, or positional accuracy. The School District specifically disclaims any warrany, either segress or implicit, including, without limitation, the implied warranties of merchantability and fitness for a particular purpose. The burden of determining accuracy, timeliness, merchantability, and fitness for a particular use rests solely on the requestor, and the requestor assumes all tirk at o quality and performance. In no event will the School District or its solf be liable for any direct, inicidental, peecil, consequential, or other damages, including, without limitation, loss of profit, atting out of the use of the data, information, and maps even if the School District can is solf be liable for possibility of such damages. The requestor acknowledges and accepts the limitations of the data, information, and maps, including, without limitation, the fact that the data, information, and maps are dynamic and are in a constant state of maintenance, correction, and update. Proposed Streets to Transfer from Celebration High School to Osceola High School 2023/2024

Streets to Transfer fro	m Celebration High to Osceola High
ANTIGUA PL	N HOAGLAND BLVD
ARMSTRONG BLVD	JAMAICA RUN LN
BAY CLUB CIR	KEY WEST CT
BERMUDA WAY LN	NAUTICAL WAY
BONAIRE BLVD	OAK CANOPY CT
BOWLINE CIR	SAN CRISTOBOLO DR
BREAKWATER WAY	SAN GALLO DR
W CARROLL ST	SAN SEBASTIAN DR
CAYMAN CT	SAN VITAL DR
CLUB CT	SAN VITTORINO CIR
W COLUMBIA AVE	SAN ZANOBI DR
CORSAIR AVE	SANTA MARIA DR
COZUMEL CIR	SOUTHERN OAKS CT
CROWS NEST DR	SPITFIRE AVE
ENCHANTED OAKS CIR	ST KITTS CT
FLYING FORTRESS AVE	TROPICAL ISLE BLVD
FOXHALL CIR	VENETIAN BAY DR
GALLEY CT	W VINE ST
GRAND CAYMAN CT	WAR BIRD BLVD
HIDDEN COVE PL	WESLEY CREEKSIDE DR
HIDEAWAY BAY BLVD	

2023/2024 Proposed Changes to Hickory Tree Elementary and Narcoossee Elementary Schools' Attendance Zone Boundaries



NCES to HTES

Draft redistricting proposed for SY2324

/// Draft\_NCEStoHTES

Hickory Tree Elementary

Narcoossee Elementary

Planning Services Department The School District of Osceola County, FL

NCES to HTES	School	Plan Area	Year	Grades K-5	CHOICE Sending	CHOICE Receiving	NET TOTAL K5	Functional Capacity	Functional Utilization	Functional Capacity W/ Relocatable	Functional Utilization W/ Relocatable
SB Member: 5	NCES	5	2023/2024	1,802	316	152	1,638	984	166%	1,516	108%
	NCES	5	2023/2024	1,586	312	148	1,422	984	145%	1,516	94%
Sunbridge to Open SY2425 move 372 students	NCES	5	2024/2025	1,495	329	148	1,314	984	134%	1,516	87%
	NCES	5	2025/2026	1,685	334	148	1,499	984	152%	1,516	99%
	NCES	5	2026/2027	1,976	333	148	1,791	984	182%	1,516	118%
NCES to HTES	School	Plan Area	Year	TOTAL K-8	CHOICE Sending	CHOICE Receiving	NET TOTAL K5	Functional Capacity	Functional Utilization	Functional Capacity W/ Relocatable	Functional Utilization W/ Relocatable
SB Member: 5	HTES	9	2023/2024	1,111	403	159	867	955	<mark>91%</mark>	1,153	75%
	HTES	9	2023/2024	1,277	471	163	969	955	101%	1,153	84%
	HTES	9	2024/2025	1,394	468	163	1,089	955	114%	1,153	94%
Roan Bridge to Open SY2526 move 394 students	HTES	9	2025/2026	1,147	457	163	853	955	89%	1,153	74%
	HTES	9	2026/2027	1,323	457	163	1,029	955	108%	1,153	89%

#### Notes:

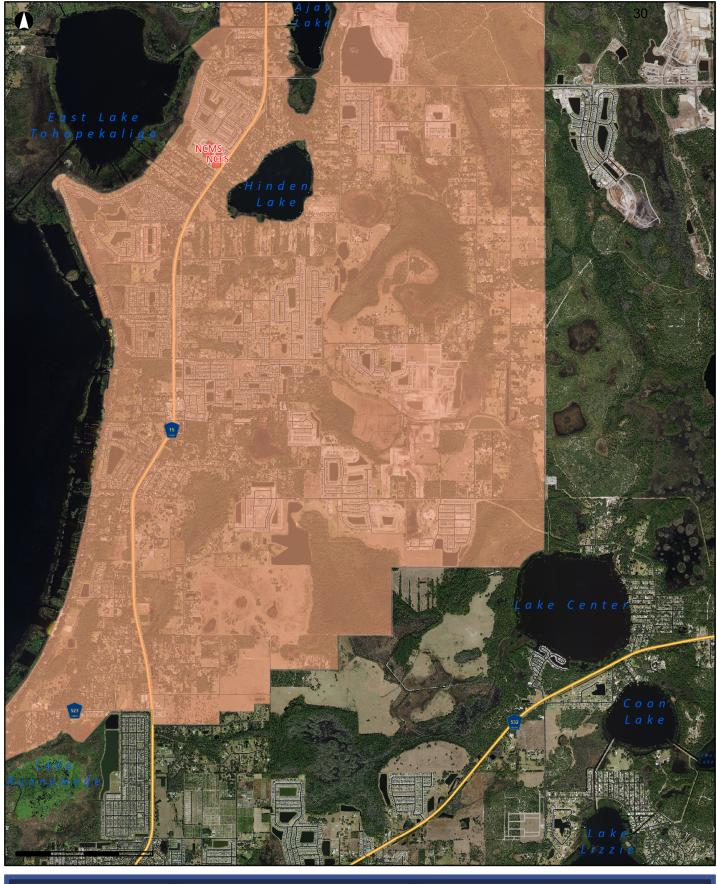
Choice in and out based on current calculations

Assumes all students in redistricting area go to the new school

Assumes 6 relocatable units placed at HTES prior to the 2023/24 school year

Does not account for future redistricting which may occur for the 2024/25 or 2025/26 school years

There is the potential of a new Charter school to open for the 2024/25 school year within the NCES, NCMS, and HRHS attendance zones, this has the potential to change projections students in the Narcoossee Rd, Harmony Community, and Hickory Rd areas Draft attendance boundaries for Sunbridge and Roanbridge have not been finalized, therefore, total students effected by school openings may change



Proposed Attendance Boundary Narcoossee Elementary SY2023/24

Draft redistricting proposed for SY2324

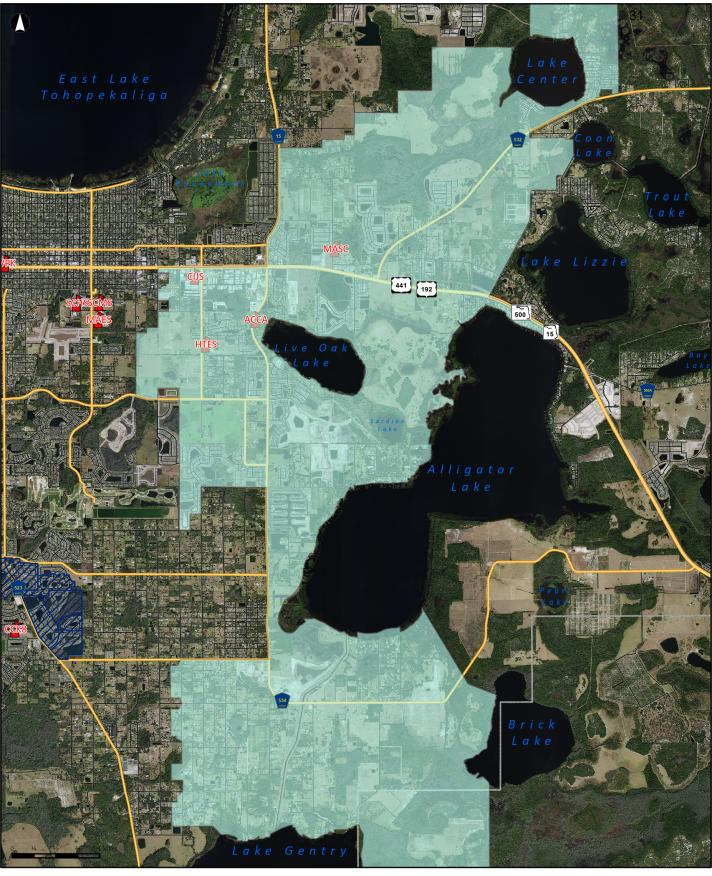
Planning Services Department The School District of Osceola County, FL



#### Schools

- Hickory Tree Elementary
- Narcoossee Elementary

Disclaimset All data, information, and maps are provided "as is" without any warranty or representation of accuracy, timeliness, or completeness. The School District of Oscola County, Horida (the "School District") cannot accept any responsibility for errors, omissions, or positional accuracy. The School District specifically disclaims any warranty, either sepress or implicit, including: without limitation, the implied warranties of mechantability and fitness for a particular purpose. The burden of determining accuracy, timeliness, merchantability, and fitness for a particular use rests solely on the requestor, and the requestor assumes all tisk as to quality and performance. In no event will the School District or its off be liable for any direct, indicental, pescil, consequential, or other damages, including, without limitation, loss of profit, artising out of the use of the data, information, and maps even the limitations of the data, information, and maps, including, without limitation, the fact that the data, information, and maps are dynamic and are in a constant state of maintenance, correction, and update.



Proposed Attendance Boundary Hickory Tree Elementary SY2023/24

> Draft redistricting proposed for SY2324 <u>Planning Services Department</u> The School District of Osceola County, FL

Schools

- Hickory Tree Elementary
- Narcoossee Elementary

Disclaimset All data, information, and maps are provided "as is" without any warranty or representation of accuracy, timeliness, or completeness. The School District of Oscola County, Horida (the "School District") cannot accept any responsibility for errors, omissions, or positional accuracy. The School District specifically disclaims any warranty, either sepress or implicit, including: without limitation, the implied warranties of mechantability and fitness for a particular purpose. The burden of determining accuracy, timeliness, merchantability, and fitness for a particular use rests solely on the requestor, and the requestor assumes all tisk as to quality and performance. In no event will the School District or its off be liable for any direct, indicental, pescil, consequential, or other damages, including, without limitation, loss of profit, artising out of the use of the data, information, and maps even the limitations of the data, information, and maps, including, without limitation, the fact that the data, information, and maps are dynamic and are in a constant state of maintenance, correction, and update. Proposed Streets to Transfer from Narcoossee Elementary to Hickory Tree Elementary 2023/2024

Streets to Transfer from Narcoossee Elementary to Hickory Tree Elementary									
ADAM ST	GENESIS CT	PARKWAY EAST							
APPLE ST	GOLD CREST DR	PERCH DR							
ASHTON PARK PL	GOLDEN RIVER LN	PINE ISLAND DR SOUTH							
ASHTON PARK BLVD	GREEN DRAGON DR	PUFFIN RD							
BENNETT CT	HANSOM RD	RAIN LILY PL							
BERNETTI PL	HARKLEY RUNYAN RD	RIB AVE							
BLUEPOINT ST	HAYWOOD RUFFIN RD	RIVER CREST AVE							
BONAVENTURE DR	E IRLO BRONSON MEM HWY	RIVERSIDE WAY							
BONNIE CT	JESS CT	ROPER RD							
CREATION ST	JUDITH CT	SERPENT CT							
DARYL CT	K C DURHAM RD	SHIPWRECK LN							
DEEPWATER DR	LAGUNA CIR	ST FRANCIS LN							
DIANE CT	LILLIAN LEE RD	STAR RUBY AVE							
EDEN DR	MAINSAIL LN	STARBOARD DR							
EVE ST	MAURY RD	TEMPTATION CT							
FALL ST	S NARCOOSSEE RD								
FIDDLEWOOD WAY	NEWTON CT								
FIG LEAF ST	NORA TYSON RD								
FOXTAIL FERN WAY	NORTH SHORE DR								